This photomontage has been prepared based on the indicative WTG Layout 18 Nov 2024. The Wind Farm development is not final and subject to change



EXISTING VIEW



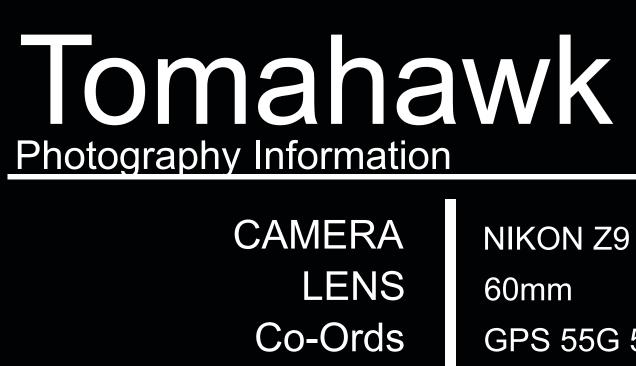
PHOTOMONTAGE



WIREFRAME





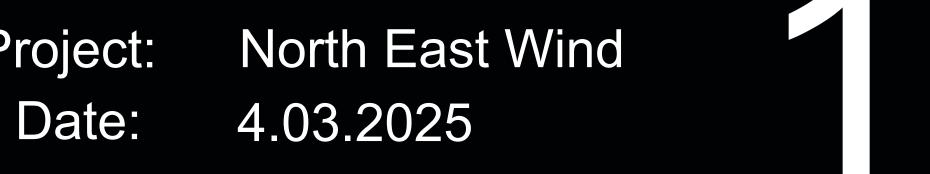


Camera Height DATE

NIKON Z9 GPS 55G 565274.17 m E, 5474837.59 m S 1.7m 28.10.2024



Project:



This photomontage has been prepared based on the indicative WTG Layout 18 Nov 2024. The Wind Farm development is not final and subject to change



Photomontage

D

E: hayden@landformarchitects.com.au P: 0438 677 175

Ν

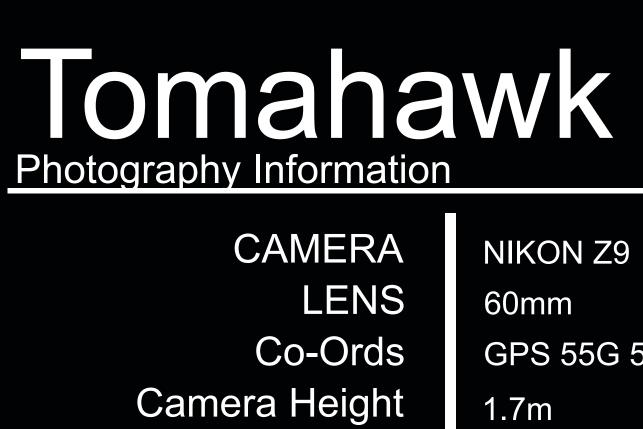
L

ARCHITECTS

RM

0





90°

DATE

GPS 55G 565274.17 m E, 5474837.59 m S 1.7m 28.10.2024



100°


Project: Date:








This photomontage has been prepared based on the indicative WTG Layout 18 Nov 2024. The Wind Farm development is not final and subject to change







CAMERA LENS Co-Ords Camera Height DATE



NIKON Z9 60mm GPS 55G 565274.17 m E, 5474837.59 m S 1.7m 28.10.2024



Proje Da

ect:	North East Wind
te:	4.03.2025